



Village of Bradley

Terry Memenga, Director, Public Works

Thank you to the Village of Bradley Parks Committee for your assistance in guiding this Parks Assessment Plan.

Michael Watson, Mayor Pro Tem Rob Romo, Finance Director Terry Memenga, Public Works Director Darren Westphal, Trustee Brian Tieri, Trustee Bob Redmond, Trustee Brian Billingsley, Trustee Dennis Peters, Public Works Supervisor

> Prepared by Teska Associates 627 Grove Street Evanston, IL 60201



Submitted July 26, 2021

Cover Photo: Will Ponikvar Park

TABLE OF CONTENTS

INTF	RODUCTION	5
PAR	T 1 : PARKS INVENTORY AND ASSESSMENT	
	BLATT PARK	8
	CAP ESTATES PARK	10
	FRANKLIN PARK	12
	GLENN'S PARK	14
	HELGESON MEMORIAL PARK	16
	JEANETTE PARK	18
	JOHN'S PARK	20
	LEGION PARK	22
	LIL'S PARK	24
	LION'S PARK	26
	NEWTOWNE PARK	28
	NORTHFIELD PARK	30
	WILL PONIKVAR PARK	32
	QUAIL PARK	34
	ROBERT O. MARTIN SPORTS COMPLEX	36
	RUDY'S MEMORIAL PARK	38
PAR	T 2: ELEMENTS	40
PAR	T 3: COST ESTIMATES	44
REFI	ERENCES	47

TABLE OF CONTENTS

3



Legion Park

INTRODUCTION

Project activities associated with this report include the following:

- November 5, 2020 Site Reviews and analysis
- ► Winter 2020-2021 Staff coordination, draft report preparation and staff review
- ► March 11, 2021 Parks Committee review meeting #1
- ► April 15, 2021 Parks Committee review meeting #2
- ► July 26, 2021 Village Board Review



Playground equipment at Quail Park



Picnic shelter at Lion's Park

- The ADA Accessibility Guidelines are the primary basis for the evaluation of existing parks facilities and their compliance to current design standards.
- ► PART 1: PARK INVENTORIES AND ASSESSMENTS
- ► PART 2: ELEMENTS
- ► PART 3: COST ESTIMATES

This Parks Assessment Plan was undertaken to help guide future planning and grant application efforts for the Village of Bradley. The report provides a snapshot of existing conditions for the (16) Village-owned park facilities in Bradley. In addition to recording existing park inventories, the plan also makes general design recommendations, with associated estimated costs, for all Village-owned park facilities in Bradley.

Bradley is located in Kankakee County. Over 40 acres of parkland serve this Village of approximately 15,314 people. Park sites range in scale from quarter acre neighborhood playlots to the sprawling 15 acre Lil's Park. A majority of parks in the Village feature playground equipment. Other amenities include baseball fields, picnic shelters, a walking track, tennis courts, and access to the Kankakee River. The Public Works department is responsible for park maintenance and operations.

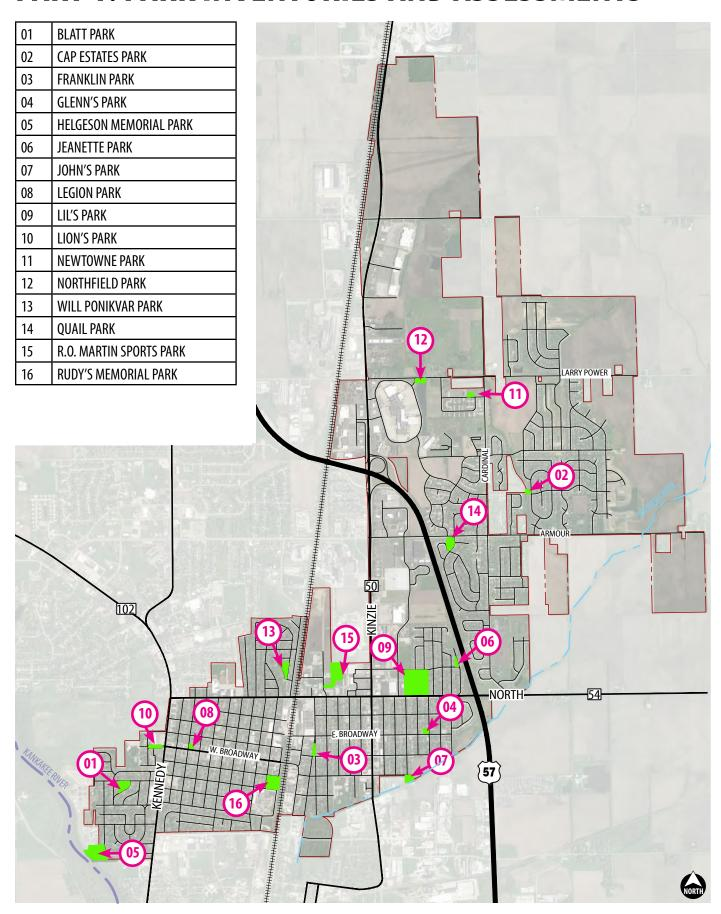
On-site inventories were conducted d by Teska Associates landscape architects on November 05, 2020. The purpose of this field work was to inventory and record existing park facility conditions, such as structures and topographical features, traffic and pedestrian circulation, perimeter conditions, and other surrounding influences within each park site. Parks conditions were reviewed and evaluated for their conformance to current access and design standards as delineated by the Americans with Disabilities Act (ADA) and the ADA Accessibility Guidelines for Buildings and Facilities (ADAAG). The ADA Accessibility Guidelines for Buildings and Facilities (ADAAG) as published by the U.S. Architectural and Transportation Barriers Compliance Board is the primary basis for evaluating existing parks facilities and their compliance to current design standards. The inventory includes the general locations, materials, and conditions of existing parks facilities. To-scale base maps were created for each park using a combination of GIS data and aerial photography.

This Assessment Plan illustrates existing facilities and their status of compliance to current design standards. Recommendations address specific safety, accessibility, and circulation issues and identify possible improvements that can be made in order for parks to meet the design standards. The plan is organized in 3 parts. Part 1 illustrates each park with a map, inventory list and site photos, and lists specific accessibility issues and recommendations for each individual park. Part 2 provides additional information for accessibility and park element issues that recur across various Village parks. Cost estimates for accessibility improvements are provided in Part 3.



View of the Kankakee River at Helgeson Memorial Park

PART 1: PARK INVENTORIES AND ASSESSMENTS



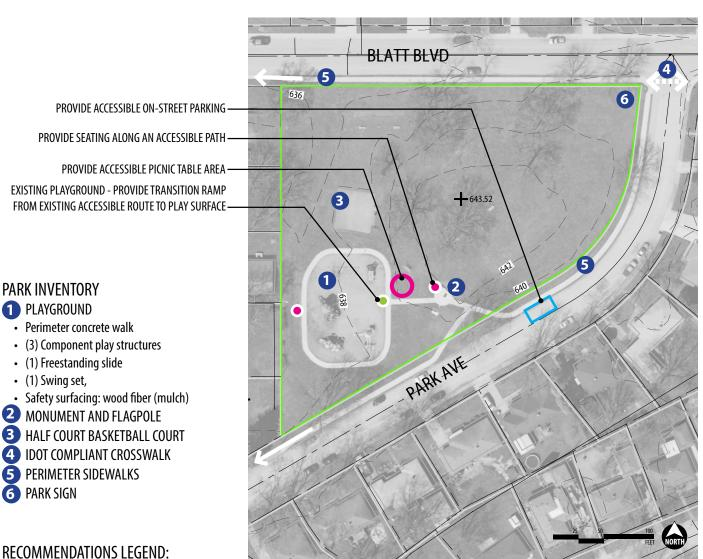
01 BLATT PARK

Blatt Blvd. and Park Ave.

PARK DESCRIPTION

(2) Acre neighborhood park featuring a playground, memorial monument, half-court basketball and open lawn areas.





PLAY SURFACE TRANSITION RAMP

ACCESSIBLE PICNIC TABLE AREA

SEATING ALONG ACCESSIBLE PATH

HANDICAP ACCESSIBLE ON-STREET PARKING



Black and White elevated component play structure has exposed and rusting fasteners



Ground Play Components: Swings and Freestanding Slide



Vanmeter Cemetery Memorial



Park seating is aluminum benches with dedication plaques



Playground includes 3 separate elevated component structures



Purple and Blue elevated component play structure.

Park:

- Park Access: Blatt Park is connected to the neighborhood sidewalk network with IDOT compliant curb ramps
- Seating:
 - ► Recommendation to provide park benches along an accessible route.
- ☐ Picnic Tables: Park has 2 picnic tables freestanding in lawn areas.
 - ► Provide (1) accessible picnic area with ADA picnic table on concrete pad, connected by an accessible route.
- Signage: Proper signage is not posted for the blind.
 - ► Recommendation: provide braille signage
- ☐ Parking: on-street parking is available.
 - ► Recommendation: provide (1) accessible parking spot with accessible route to park amenities.

Playground:

- ☐ Playground Access: no accessible route to enter play area.
- ► Provide transition ramps from the concrete perimeter walkway to the mulch play surface.
- Playground safety information signage not present.
- Accessible play features: This playground appears to have been recently reconstructed, at that time the ADA requirements for minimum quantity and types for ground accessible play elements would have applied. There should be (1) additional ground level play event to meet code requirements.
- ☐ Black and white component structure has exposed and rusting fasteners that pose safety risk.
 - ► Recommend to remove this component structure and provide another ground level play element, such as a stand alone spinner or climber.

GUIDE NOTE: All Recommendations listed under the triangle bullets (>) are included in Part 3 Cost Estimates.

02 CAP ESTATES PARK

West Cap Cir. and Surry Dr.

PARK DESCRIPTION

(0.33) Acre neighborhood pocket park with playground and picnic shelter. Stream runs through the back of the site. Adjacent open space is a drainage basin.







Picnic shelter with 2 tables



Path connection from sidewalk to shelter



Elevated component play structure



Swings



Sidewalk curb ramps are not IDOT compliant



There is not an accessible route or transition to play area

Park:

- Signage: Proper signage is not posted for the blind.
 - ► Recommendation: provide braille signage.
- Park Access: Cap Estates park is connected to neighborhood sidewalks. Existing crosswalk does not meet IDOT requirements.
- Picnic Shelter has 2 tables.
 - ► Provide (1) accessible picnic table.

Playground:

- ☐ Playground Access: no accessible route to enter play area.
 - Recommendation: Provide accessible route connection to playground and transition curb from path to rubber mulch play surface.

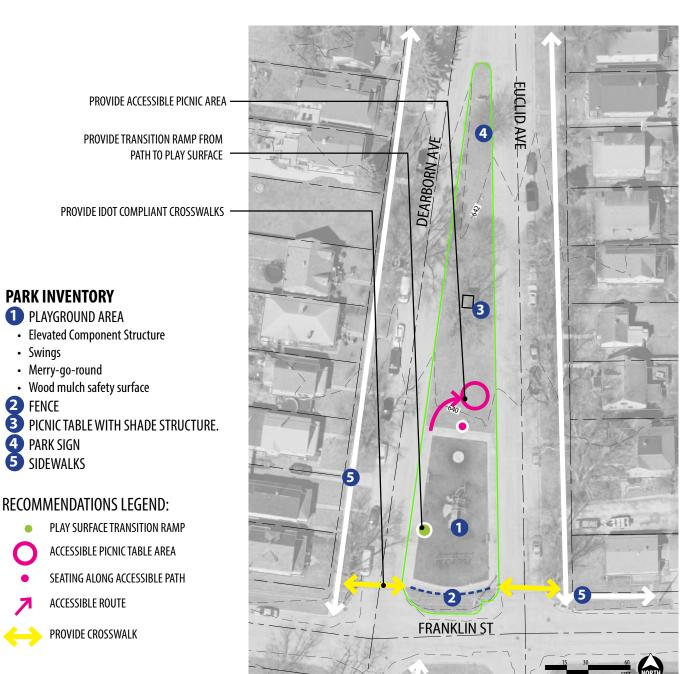
03 FRANKLIN PARK

S Euclid Ave. and Franklin St.

PARK DESCRIPTION

(0.25) Acre neighborhood pocket park set in large roadway parkway. Features playground and picnic table with shade structure.







Curb ramps are not IDOT compliant a do not connect with a crosswalk



Elevated play component structure




Merry-Go-Round is ground level accessible play component.



Bench in playground area. Footings are exposed and seat height is above the 19" maximum.



Transfer platform provides access to elevated play components



Elevated play component structure

Park:

- Park Access: Franklin Park provides an accessible path around the playground. The neighborhood has a sidewalk network, but there are not IDOT compliant crosswalks connecting the park to sidewalks across the street.
- ☐ Signage: Proper signage is not posted for the blind.
 - ► Recommendation: provide braille signage.
- Seating: No accessible seating available.
 - ► Recommendation: provide accessible park benches.
- Picnic Tables: Park has 1 covered picnic table, not connected by accessible route.
 - ► Provide (1) accessible picnic area.

Playground:

- Playground Access: no accessible route to enter play area.
- Recommendation: Provide transition curb from path to wood mulch play surface.
- Merry-go-round does not meet safety guidelines
 - ► See Recommendations for MERRY-GO-ROUNDS on page 43

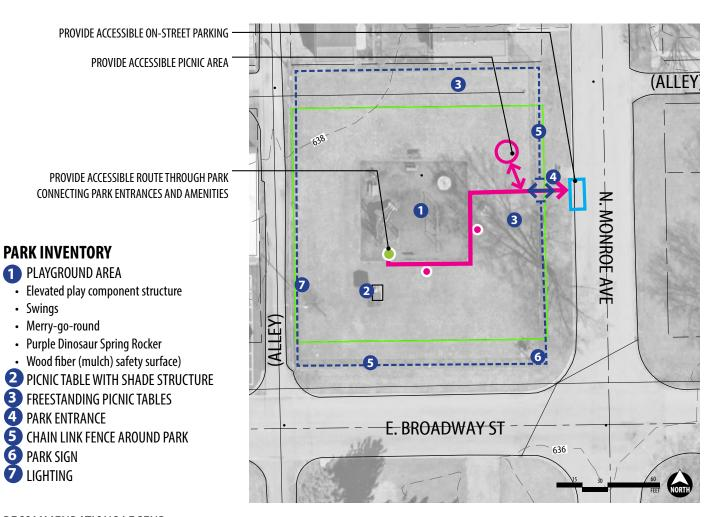
04 GLENN'S PARK

E. Broadway St. and N. Monroe Ave.

PARK DESCRIPTION

(0.45) acres neighborhood park with playground, open lawn and picnic tables. Site is controlled by a chain link fence.





RECOMMENDATIONS LEGEND:

- PLAY SURFACE TRANSITION RAMP
- HANDICAP ACCESSIBLE ON-STREET PARKING
- ACCESSIBLE PICNIC TABLE AREA
- SEATING ALONG ACCESSIBLE PATH
- ACCESSIBLE ROUTE



(2) Freestanding picnic tables. Park perimeter is controlled by a chain link fence.



Elevated play component structure. Transfer station is provided.



Safety surface level is too low relative to play equipment.



Dinosaur rocker installation does not meet safety quidelines.



Covered picnic table. No accessible tables provided.



Ground level play panel has been removed.

Park:

- Park has no interior accessible routes.
- Recommendation: create a pathway system to connect playground and picnic table with park entrance.
- Park is not connected to a neighborhood pedestrian network. Neighborhood does not have sidewalks or crosswalks.
- Signage: Proper signage is not posted for the blind.
 - ► Recommendation: provide braille signage.
- ☐ Parking: on-street parking is available.
 - ► Recommendation: provide (1) accessible parking spot with accessible route to park amenities.
- Seating: No accessible seating available.
 - ► Recommendation: provide accessible park benches
- Picnic Tables: Park has 1 covered picnic table and 2 freestanding picnic tables. No tables are connected by accessible route.
 - ► Provide (1) accessible picnic area.

Playground:

- ☐ Safety Surface is too low relative to play equipment
 - Recommendation: Increase level of safety surface to meet impact attenuation and height requirements for play equipment, including slide exit and transfer platforms. For example, transfer platform should be between 11-18" above safety surface.
- ☐ Playground Access: no accessible route to enter play area.
 - Recommendation: Provide accessible route connection to playground and transition curb from path to wood mulch play surface
- Merry-go-round does not meet safety guidelines
 - ► See Recommendations for MERRY-GO-ROUNDS on page 43
- Purple dinosaur spring rocker does not meet safety guidelines
- See Recommendations for <u>DINOSAUR SPRING ROCKER on page 42</u>

GUIDE NOTE: All Recommendations listed under the triangle bullets (>) are included in Part 3 Cost Estimates.

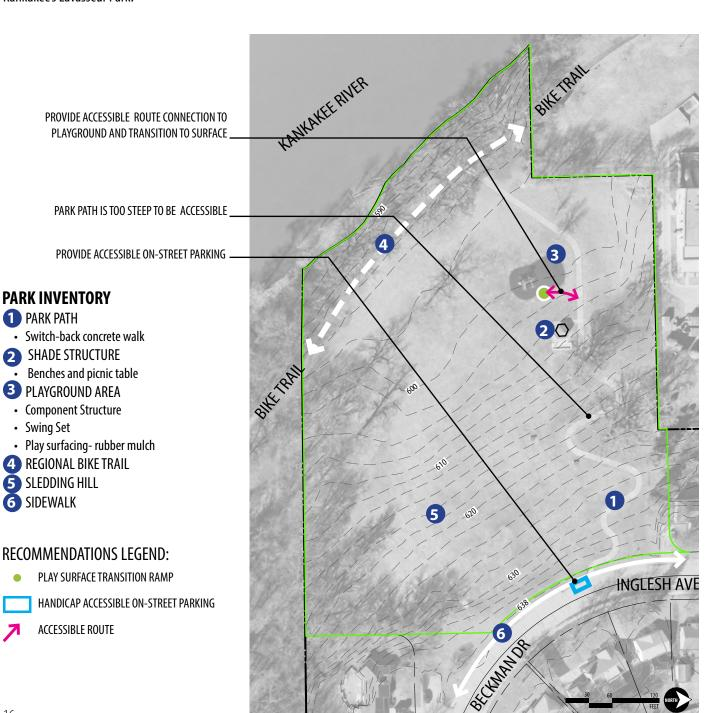
05 HELGESON MEMORIAL PARK

Inglesh Ave. and Beckman Dr.

PARK DESCRIPTION

(6) Acre park with mix of active and passive recreation. Features include large open lawn spaces, river front access, playground and shade structure with seating. The sloped property is a popular sledding hill. The park is bordered on the east by the Kankakee river, on the north by the KRMA wastewater treatment plant and a residential lot. South of the Helgeson Park is the City of Kankakee's Lavasseur Park.







Park path follows a switch back pattern down the hill. Many sections of the path exceed 5% slope



Shade shelter with benches and (1) picnic table



Provide an accessible route to playground



Regional bike path goes through Helgeson Park

Park:

- Universal Access: switch back path is over 5% slope in many cases, with some locations going over the maximum allowable 8%. Paths over 5% ought to be designed to the requirements of ADA ramps, including hand rails and landings. Thus the playground and the pavilion seating area are not considered accessible. Future park improvement efforts should consult with engineers to determine feasibility and associated costs for path reconstruction.
- Signage: Proper signage is not posted for the blind.
 - ► Recommendation: provide braille signage.
- Parking: on-street parking is available.
- ► Recommendation: provide (1) accessible parking spot with accessible route to park amenities.
- ☐ Seating:
 - Recommendation provide park benches along an accessible route.

GUIDE NOTE: All Recommendations listed under the triangle bullets () are included in Part 3 Cost Estimates.

☐ Note from Parks Department: Helgeson park is a popular destination for sledding in the winter, for which there is not adequate parking available.

Playground:

- ☐ Playground Access: no accessible route to enter play area.
 - ► Recommendation: Provide accessible route connection to playground and transition curb from path to rubber mulch play surface.
- ☐ Ensure that appropriate safety surface levels are maintained.

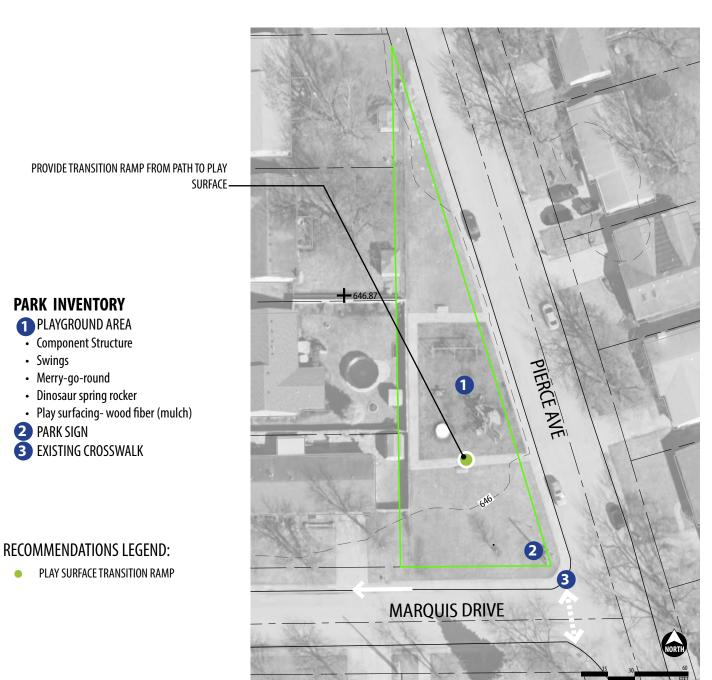
06 JEANETTE PARK

Pierce Ave. and Marquis Dr.

PARK DESCRIPTION

(0.25) Acre small neighborhood pocket park with playground











Swings



Merry-go-round and dinosaur spring rocker



Existing crosswalk does not meet IDOT requirements



Ground level play panel



Merry-go-round does not meet safety guidelines, clear space under platform is too tall.

Park:

- Park Access: Jeanette park is connected to sidewalk network. There is an existing crosswalk at Marquis and Pierce. Crosswalk and curb ramp do not meet current IDOT requirements.
- Signage: Proper signage is not posted for the blind.
- ► Recommendation: provide braille signage.

Playground:

- ☐ Playground Access: no accessible transition to playground surface
 - Recommendation: Provide transition ramp from path to wood mulch play surface.
- Merry-go-round does not meet safety guidelines
 - See Recommendations for <u>MERRY-GO-ROUNDS on page 43</u>
- Purple dinosaur spring rocker does not meet safety guidelines
- ► See Recommendations for <u>DINOSAUR SPRING ROCKER on page 42</u>

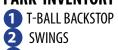
07 JOHN'S PARK

Liberty St. & Jefferson Ave.

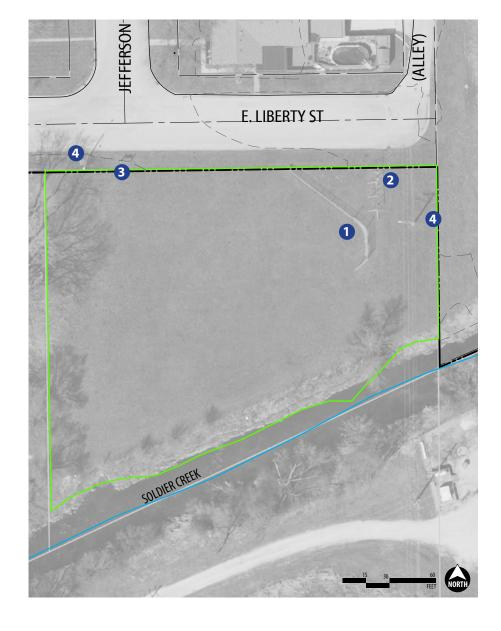
PARK DESCRIPTION (1.0) Acre park with T-ball backstop



PARK INVENTORY



PARK SIGN
LIGHTING





Swings at John's Park do not provide proper safety surfacing



Baseball diamond. No player or spectator seating provided



Park has no interior paths and there are no sidewalk connections

Park:

- ☐ Signage: Proper signage is not posted for the blind.
 - ► Recommendation: provide braille signage.
- Park has no interior accessible routes.
- Park is not connected to an accessible pedestrian network. Neighborhood does not have sidewalks or crosswalks.

Playground:

- Swings at John's park do not meet safety or accessibility recommendations. Safety Surfacing is required for the full area of use zone of the swings (see PPSH section 5.3.8.3.3), with an impact attenuation rated for per the Fall Height, which is measured as the difference from the pivot point of the swing to the ground surface, field measured at 10'.
 - ► Recommendation: Options include removing swing set or installing proper play safety surfacing and provide accessible route with transition curb to access swings.

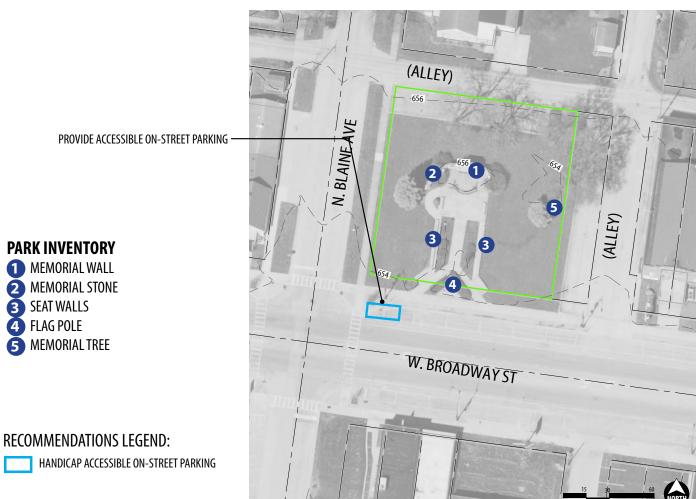
08 LEGION PARK

855 W Broadway St.

PARK DESCRIPTION

(0.44) Acre veterans memorial park in downtown area of Bradley. Next to the American Legion Post building. Formal park with monuments.







Seat walls have superficial skateboard barriers attached.



World War I Veterans Memorial. Natural stone monument with brass plagues.



Stone masonry monument. Central granite tablets commemorate World War II veterans. Sidewalls feature plaques commemorating veterans of the Gulf, Korean and Vietnam wars.



Crosswalks are not IDOT compliant



Lamp has been removed. Base and wires remain which poses a safety hazard and should be addressed



Flag pole

Park:

- ☐ Signage: Proper signage is not posted for the blind.
 - ► Recommendation: provide braille signage.
- Parking: on-street parking is available.
 - ► Recommendation: provide (1) accessible parking spot with accessible route to park amenities.
- Monument: Steps do not provide compliant handrails. No ramp or other means of universal access to platform.
- Park Access: Sidewalk does not provide compliant curb ramps at pedestrian crossings.
- □ Note: Lamp post removed, remaining base is damaged. Electrical wires capped.

09 LIL'S PARK

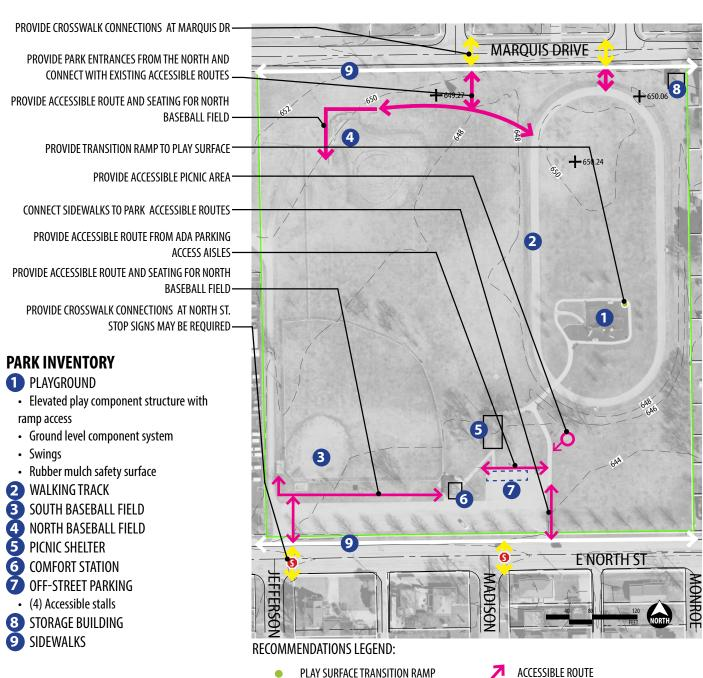
1373 E. North St.

PARK DESCRIPTION

(14.5) Acre large regional park with features that include baseball fields, a walking track, playground, picnic shelter, and open space, with off-street parking and a bathroom building.



PROVIDE CROSSWALK



ACCESSIBLE PICNIC TABLE AREA



Walking track



Ramp access to elevated play component structure



Utility poles and Emergency alert siren. Picnic shelter in the background



Parking lot and South Baseball Field



Restroom Building (Restrooms, drinking fountains, utilities)



Ground level play component structure

Park:

- Accessible park route does not connect to sidewalks on either north or south sides of park, nor to the baseball fields.
 - ► Provide continuous accessible route connecting all park amenities and entrances.
- Parking: Park has off-street parking with (4) Accessible stalls.
 - ► Provide accessible route from ADA access aisles to park paths.
- Park does not have safe pedestrian access. Provide crosswalks across North St. and Marquis Dr.
 - Traffic study required for crosswalks across North St.
- Signage: Proper signage is not posted for the blind.
 - ► Recommendation: provide braille signage.
- Picnic Shelter has (7) tables with (1) ADA table provided. Neither of the (2) grills stations are accessible.

- Individual Picnic areas: There are (2) concrete pads that are likely intended to be for picnic tables but are empty. There are a handful of freestanding picnic tables throughout the park.
 - Provide at least (1) ADA accessible individual picnic area.

Playground:

- Playground Access: no accessible transition to safety surface.
- Recommendation: Provide transition curb from path to rubber mulch play surface.

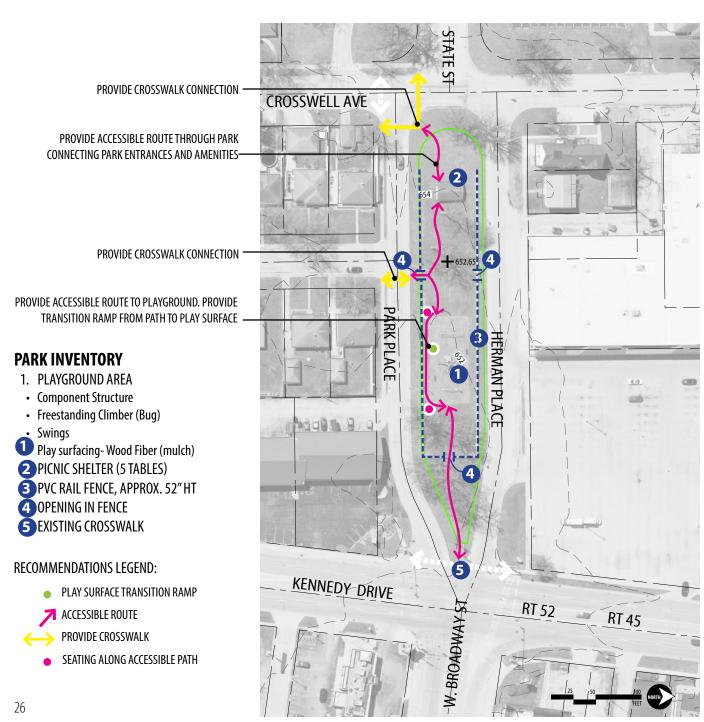
10 LION'S PARK

W. Broadway St./ Park Pl. & Kennedy Dr.

PARK DESCRIPTION

(0.75) Acre park located within large parkway area between Park Place and Herman Place, at west side of intersection of Broadway St. and Kennedy Dr. Bradley West Elementary school is to the west of the park across Crosswell Ave. Park features play area, picnic shelter and open lawns. Park is sponsored by the Lion's club.







East park entrance



South park entrance



Bench in playground area. Seat height is too high, measured at approx 26", max per code is 19"



Picnic Shelter. Provide accessible route to shelter connecting to park entrances. Provide ADA picnic table.



Transfer Platform at elevated play component structure



Remnants of safety surface level indicator sticker.

Park:

- Park has no interior accessible routes.
- Recommendation: create a pathway system to connect playground and picnic shelter with park entrances.
- Park has limited access to neighborhood pedestrian network.
 The only available crosswalk connection to the park is along Kennedy
 Dr. Recommendation: Provide crosswalk and sidewalk connections at corners of Crosswell Ave and State St, and Park Place and Stanek Court
- Signage: Proper signage is not posted for the blind.
 - ► Recommendation: provide braille signage.
- Seating: No accessible seating available.
- Recommendation to provide accessible park benches along an accessible route.

Playground:

☐ Safety Surface is too low relative to play equipment. Recommendation: Increase level of safety surface to meet impact attenuation and height requirements for play equipment, including slide exit and transfer platforms. For example, transfer platform should be between 11-18″ above safety surface.

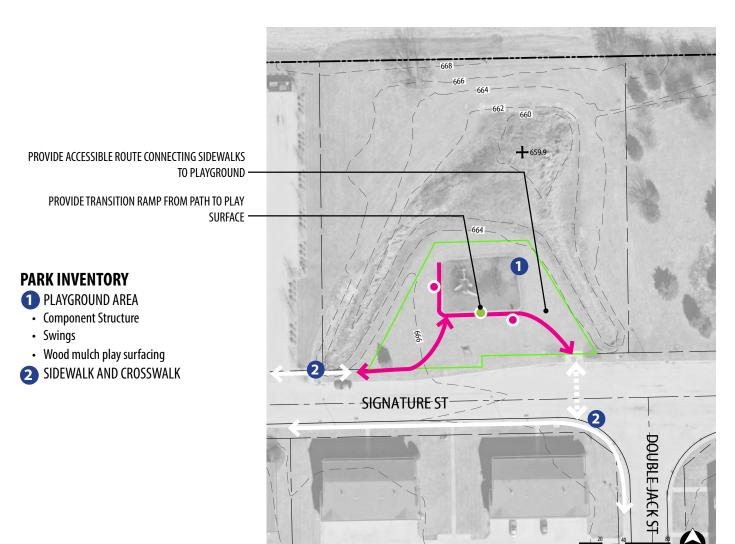
11 NEWTOWNE PARK

819 Signature St.

PARK DESCRIPTION

(1.66) Acre neighborhood pocket park with playground. Adjacent open space is a drainage area.





RECOMMENDATIONS LEGEND:

- PLAY SURFACE TRANSITION RAMP
- ACCESSIBLE ROUTE
- SEATING ALONG ACCESSIBLE PATH



Elevated play component structure



Elevated play component structure



Crosswalk and bus stop platform



Playground



Transfer platform measured approx. 10" above surface



Bike rack with sponsorship logo

Park:

- Park has no interior accessible routes.
- Recommendation: create a pathway system to connect playground and picnic table with crosswalk
- ☐ Signage: Proper signage is not posted for the blind.
 - ► Recommendation: provide braille signage.
- Seating: No accessible seating available.
- Recommendation: provide park benches along an accessible route

➤ Playground:

- ☐ Safety Surface is too high relative to play equipment, transfer platform should be between 11-18" above safety surface.
- ☐ Playground Access: no accessible route to enter play area.
- Recommendation: Provide accessible route connection to playground and transition curb from path to play surface.

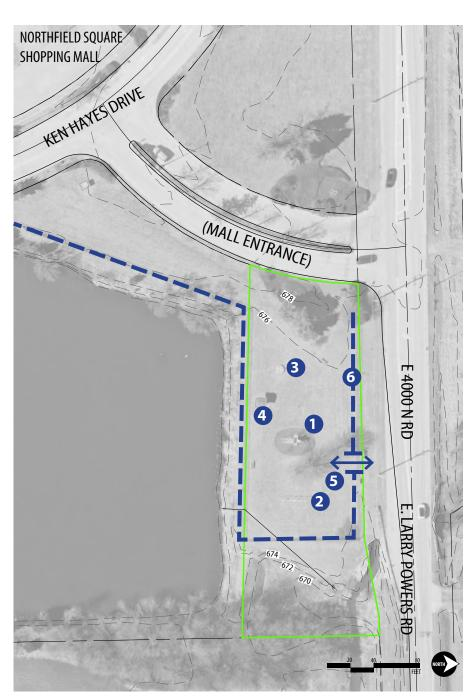
12 NORTHFIELD PARK

Larry Power Rd. and Ken Hayes Dr.

PARK DESCRIPTION

(1.66) Acre playground and open space. Adjacent to drainage pond. Outlot of Northfield Square shopping mall.





PARK INVENTORY

1 ELEVATED PLAY STRUCTURE

2 SWINGS

3 MERRY-GO-ROUND

4 PICNIC TABLE WITH SHADE STRUCTURE

5 ENTRANCE

6 CHAIN LINK FENCE



Picnic table with shade structure



Playground equipment footings are exposed. Safety surface mulch is extremely compacted and overgrown



No safety surfacing at Swings



Play equipment does not meet current design standards



Entrance to park along E. Larry Powers Rd



Safety Surfacing is too low for play equipment height requirements and impact attenuation requirements

Park:

Park Accessibility: Northfield Park is completely inaccessible. There are no sidewalk connections and it is not within a safe 10 minute walk from any residential areas.

Playground:

- ☐ Play equipment is aged and in poor condition and poses safety risks.
- Play surfacing at structure is extremely low and compacted. Footings are exposed
- No safety surfacing provided at swings or merry-go-round

- ► RECOMMENDATION: Remove all play equipment. [temporary]
- Consider concepts to reconstruct entire park as a naturalized area with passive recreation opportunities. Provide sidewalk connection to parking at Mall lot.

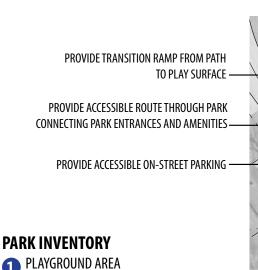
13 WILL PONIKVAR PARK

Hemlock Ln. and Ivy Ln.

PARK DESCRIPTION

(1.66) Acre neighborhood park. Features playground, tennis, basketball, picnic shelter, open lawn space.





- PLAYGROUND AREA
 - Elevated play component structure
 - Swings
 - Climbing structure
 - Purple Dinosaur Spring Rocker
 - · Rubber mulch safety surface
- 2 PICNIC SHELTER
- PICNIC TABLE WITH SHADE STRUCTURE.
- 4 PARK ENTRANCE
- **5** CHAIN LINK FENCE
- 6 PARK SIGN
- 7 HALF-COURT BASKETBALL
- **8** TENNIS COURT

RECOMMENDATIONS LEGEND:

PLAY SURFACE TRANSITION RAMP

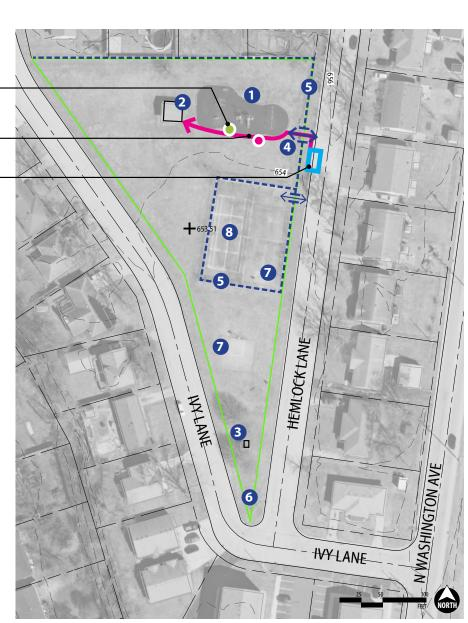


HANDICAP ACCESSIBLE ON-STREET PARKING

SEATING ALONG ACCESSIBLE PATH



ACCESSIBLE ROUTE





Picnic table with shade structure



Stub from partially removed tennis net post



Playground





Picnic shelter

Park Entrance at Hemlock Lane

Assessment and Notes:

Park:

- Park has no interior accessible routes.
 - Recommendation: create a pathway system to connect playground and picnic shelter with park entrance.
- Park is not connected to a neighborhood pedestrian network. Neighborhood does not have sidewalks or crosswalks.
- ☐ Signage: Proper signage is not posted for the blind.
 - ► Recommendation: provide braille signage.
- Parking: on-street parking is available.
 - ► Recommendation: provide (1) accessible parking spot with accessible route to park amenities.
- Seating: No accessible seating available.
- ► Recommendation: provide park benches along an accessible route

- ☐ Picnic Shelter is not accessible
 - ► Create accessible route connection to picnic shelter and provide (1) accessible picnic table.
- ☐ Consider consolidating paved sport court areas (Tennis and Basketball)
- Note: Stubs of tennis net posts pose a trip hazard.

Playground:

- Playground Access: no accessible route to enter play area.
- ▶ Recommendation: Provide accessible route connection to playground and transition curb from path to rubber mulch play surface.
- Purple dinosaur spring rocker does not meet safety guidelines
- See Recommendations for <u>DINOSAUR SPRING ROCKER on</u> page 42

GUIDE NOTE: All Recommendations listed under the triangle bullets (>) are included in Part 3 Cost Estimates.

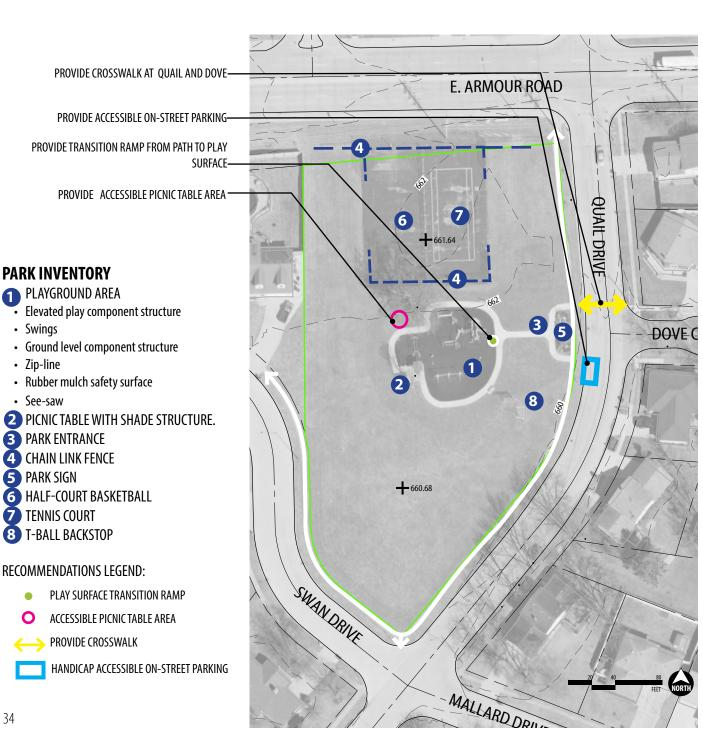
14 QUAIL PARK

Quail Dr. and Armour Rd.

PARK DESCRIPTION

(1.75) Acre neighborhood park. Features playground, tennis, basketball, T-ball and open lawn space.











Accessible bench at playground



Elevated play component structure



Sidewalks are too narrow at 3' wide. Joints are overgrown



Picnic table with shade structure



T-ball backstop

Park:

- ☐ Signage: Proper signage is not posted for the blind.
 - ► Recommendation: provide braille signage.
- ☐ Parking: on-street parking is available.
 - ► Recommendation: provide (1) accessible parking spot with accessible route to park amenities.
- Park Access: Quail park has pedestrian connections from the west and south. Provide crosswalk at Dove and Quail to connect to the east
- Perimeter ROW sidewalk is too narrow, measured as 3' wide. Minimum width for an accessible path is 4 ft (5' is recommended)
- (1) Picnic table with shade structure provided near playground
 Provide accessible picnic area.
- r Tovide accessible picific area.
- No basketball backboards at existing posts.

☐ Tennis court pavement has major cracking with weeds growing.

Playground:

- ☐ Playground Access: no accessible transition to playground surface
 - Recommendation: Provide transition ramp from path to rubber mulch play surface.
- Age group separation: bucket swings and spring rockers and generally intended for the preschool age group. Consider providing signage indicating separate age group areas.

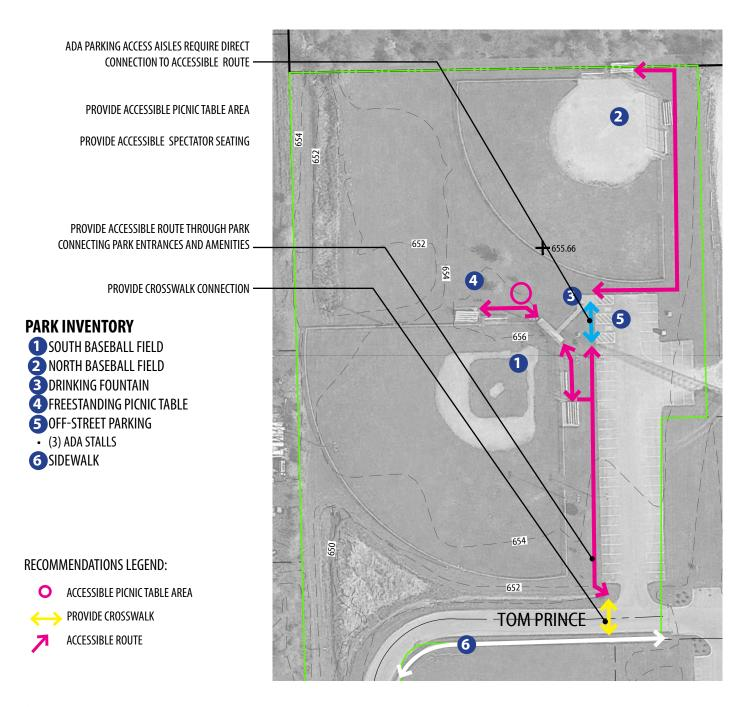
GUIDE NOTE: All Recommendations listed under the triangle bullets (▶) are included in Part 3 Cost Estimates.

15 ROBERT O. MARTIN SPORTS COMPLEX

Tom Prince Dr. (Industrial Dr.)

PARK DESCRIPTION

(4.0) Acre regional sports park. Features 2 baseball diamonds and off-street parking.





South baseball field home plate



ADA Parking does not have adequate signage or accessible route connection to amenities



Player's dugout area



Monument for field dedications



Drinking fountain and spigot



Spectator seating at south field

Park:

- Accessible routes do not extend to spectator seating areas, dugouts or pedestrian entrance.
 - ► Provide accessible routes to all park amenities and entrances
 - ► Provide space for wheel chair seating next to bleachers.
- Park Access: no pedestrian connection to park. Provide crosswalk to connect to sidewalk on Tom Prince Drive.
- ☐ Signage: Proper signage is not posted for the blind.
 - ► Recommendation: provide braille signage.
- Parking: park has off-street parking with (3) ADA stalls. ADA stalls do no have proper signage or access aisle connections.
 - ► Recommendation: Provide vertical ground-mounted signage per IDOT 58-1.04(a)
 - ► Provide accessible route connecting access aisles to park path or sidewalk.

GUIDE NOTE: All Recommendations listed under the triangle bullets (>) are included in Part 3 Cost Estimates.

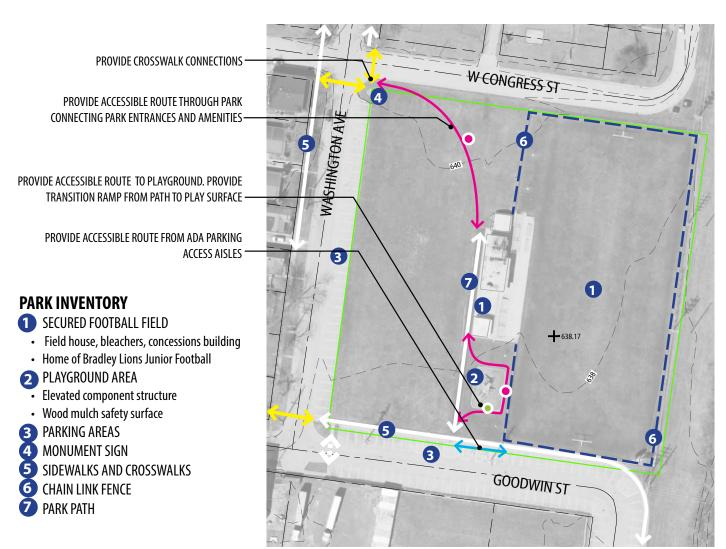
16 RUDY'S MEMORIAL PARK

200 S. Washington Ave.

PARK DESCRIPTION

(3.7) Acre park with open lawn, playground and football field, home of Bradley Lions Junior Football.





RECOMMENDATIONS LEGEND:

- PLAY SURFACE TRANSITION RAMP
- SEATING ALONG ACCESSIBLE PATH

ACCESSIBLE ROUTE

PROVIDE CROSSWALK



Elevated play component structure



Crosswalks are not IDOT compliant



ADA parking does not meet code.



Elevated play component structure



Transfer platform height meets code at approx. 17", is within the 11-18" acceptable range



Crosswalks not provided across Washington Ave

Park:

- Signage: Proper signage is not posted for the blind.
 - ► Recommendation: provide braille signage.
- Park Access: Park has limited access to neighborhood pedestrian network. Provide crosswalk and sidewalk connections at corners of Congress and Washington and Goodwin and Washington.
 - ► Recommendation: Connect sidewalks with park amenities with an accessible route.
- Parking: On-street perpendicular parking is available, including accessible parking. However, the signage and connections to the accessible parking spaces to not meet ADA requirements.
 - ► Recommendation: Provide each accessible stall with individual ground-mounted vertical signs. Provide each access aisle with a curb ramp connection to the park accessible route, per IDOT standards.
- Seating: No accessible seating available outside of the con-

GUIDE NOTE: All Recommendations listed under the triangle bullets () are included in Part 3 Cost Estimates.

trolled football arena.

Recommendation: provide accessible park benches in the open park area.

Playground:

- Playground does not provide any ground level accessible play components.
- Wood fiber mulch is compacted and deteriorated, with weeds growing in the play surface. Ensure playground safety surfaces are maintained to safety and accessibility requirements
- Playground Access: no accessible route to enter play area.
- ➤ Recommendation: Provide accessible route connection to playground and transition curb from path to wood mulch play surface.

PART 2: ELEMENTS

ACCESSIBLE ON-STREET PARKING:

On-street parking is available at most parks in Bradley. Where onstreet parking is provided there should also be accessible on-street parking. Accessible on-street parking shall meet IDOT standards (Bureau of Design and Environment Manual- Chapter 58).



EXAMPLE OF ACCESSIBLE ON-STREET PARKING

10 MINUTE WALK TO PARKS

In order to provide universal access to parks it is necessary to ensure that the pedestrian route to the park is ADA accessible. Safe routes for a 10 minute walk radius for each park should be provided with sidewalks and accessible curb ramps at intersections. Curb ramps should meet current IDOT standards.



EXAMPLE OF CURB RAMP THAT MEETS CURRENT IDOT STANDARDS. NEAR FRANKLIN PARK



EXAMPLE OF CURB RAMP THAT DOES NOT MEET CURRENT STANDARDS, AT CAP ESTATES PARK

ACCESSIBLE PICNIC TABLE:

Any park that has picnic tables should also provide ADA compliant tables for wheel chair users. Picnic shelters should have at least 1 accessible picnic table. Parks with individual picnic tables should provide at least 1 accessible picnic table on a concrete pad with an accessible route connection to a main park access point.





EXAMPLES OF DIFFERENT ADA COMPLIANT PICNIC TABLES.

ACCESSIBLE ROUTE:

All public facilities should be ADA accessible. Within parks it is important to provide accessible access to key features such as playgrounds and picnic shelters. Some requirements of an accessible route:

- Accessible ground surfaces must be stable, firm, and slip resistant. Hardened materials such as concrete and asphalt are sufficiently firm and stable for accessibility. (ADA Ch. 3)
- ☐ Maximum allowed vertical level change is 1/4" (otherwise requires bevel/ramp)
- Maximum running slope is 5% (1:20)
- Maximum cross slope is 2% (1:48)
- Recommended width is 5'

PARK ACCESSIBLE ROUTE TO PLAYGROUND AND RECOMMENDED ACCESSIBLE PICNIC TABLE SIDEWALK AND CURB RAMP FOR RECOMMENDED ACCESSIBLE PARKING

CONCEPTUAL ILLUSTRATION- ACCESSIBLE ROUTE, GLENN PARK

PLAYGROUND TRANSITION RAMP:

All park playgrounds in Bradley should provide a transition ramp from the accessible path to the play surface.



CONSTRUCTION PHOTO SHOWING A CONCRETE TRANSITION RAMP BEFORE THE SAFETY SURFACE HAS BEEN INSTALLED.

DINOSAUR SPRING ROCKER:

Several park playgrounds in Bradly feature a purple dinosaur spring rocker. In most cases it appears that these play elements have been installed improperly. The concrete footings are exposed above the play surfacing. In addition, the footings encroach the use zone, creating a safety hazard. The following are some recommendations and safety guidelines:

- Top of footing should not encroach the use zone, or else it should set below the full depth of required safety surfacing. Footing should not be exposed above surfacing.
- Fall height for spring rockers is determined by the highest part of the component, in this case the head of the dinosaur.
- Seat of rocker should be between 14 and 28" above top of safety surface level.
- RECOMMENDATION: Reinstall dinosaur spring rockers on new concrete footings that meet safety criteria
- Spring Rockers are generally intended for the preschool age
- RECOMMENDATION: Provide proper signage indicating restrictions and safety precautions

SEAT HEIGHT 14-28" ABOVE SAFETY SURFACE LEVEL

MULCH SAFETY SURFACE

DEPTH PER FALL HEIGHT

These recommendations apply to apply to all dinosaur spring rockers in Bradley parks.

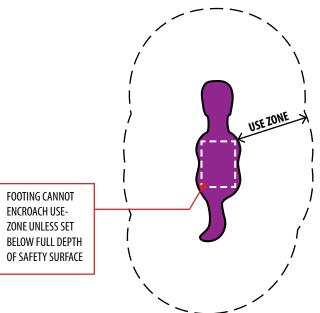





GLENN'S PARK

PONIKVAR PARK

ILLUSTRATIVE PLAN (NOT TO SCALE)







JEANETTE PARK

MERRY-GO-ROUNDS:

Several park playgrounds in Bradly have merry-go-rounds. While very popular play components, Merry-go-round spinners can be dangerous if installations do not meet recommended safety guidelines, including the following:

- Merry-go-rounds should not be used on playgrounds intended for toddlers (under 2 years).
- Merry-go-rounds may present a physical hazard to preschool-age children, this age group should always be supervised when using merry-go-rounds.
- RECOMMENDATION: Provide proper signage indicating age restrictions and safety precautions.
- Maximum allowable clearance from underside of platform to level of safety surfacing: 9 inches
- Max height top of platform from surface: preschool 14" school age: 18"
- A means should be provided to limit the peripheral speed of rotation to a maximum 13 ft/sec
- RECOMMENDATIONS:
- Opt A. Consider removing existing merry-go-rounds and replacing with alternative spinning events that meet current code and safety recommendations.
- Opt B. Retrofit existing merry-go-rounds to ensure speed limit maximum. Create a unitary play surface mound with pouredin-place rubber around base of structure to meet clearance and height requirements

These recommendations apply to all merry-go-rounds in Bradley parks.

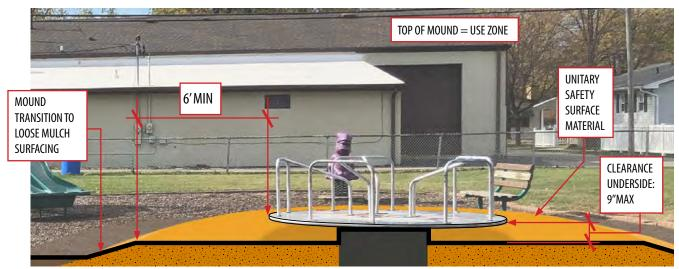


FRANKLIN PARK PLAYGROUND



GLENN'S PARK PLAYGROUND

CONCEPTUAL ILLUSTRATION, RECOMMENDATION OPTION B:



PART 3: COST ESTIMATES

The ADA Accessible Play Area Guidelines apply to all newly designed or constructed play areas. The guidelines also apply when alterations are made to existing play areas. These cost estimates for accessibility improvements are meant as a guide to aid future planning and budgeting for reconstruction projects.

Design and engineering documentation are recommended for Park and Play Area improvements.



Helgeson Memorial Park

			1		:	2	3		4		
			BLATT	PARK	CAP ESTA	TES PARK	FRANKLI	N PARK	GLENN'	S PARK	
ITEM DESCRIPTION	UNIT	UNIT PRICE	QTY	COST	QTY	COST	QTY	COST	QTY	COST	
ACCESSIBLE WALKS (5' WD)	LINEAR FEET (LF)	\$ 65.00	-	\$ -	17	\$ 1,105.00	27	\$ 1,755.00	153	\$ 9,945.00	
ACCESSIBLE PARKING SPOT (ROADWAY PAINT, CURB, SIGNAGE, CURB RAMP)	LUMP SUM	\$ 8,400.00	1	\$ 8,400.00	-	\$ -	-	\$ -	1	\$ 8,400.00	
ADA PARKING SIGN (AT EXISTING PARKING)	EACH	\$ 100.00	-	\$ -	-	\$ -	-	\$ -	-	\$ -	
ACCESSIBLE PICNIC TABLE (AT EXISTING SHELTER)	EACH	\$ 3,500.00	-	\$ -	1	\$ 3,500.00	-	\$ -	-	\$ -	
ACCESSIBLE PICNIC AREA (TABLE, NEW CONCRETE PAD)	LUMP SUM	\$ 7,765.00	1	\$ 7,765.00	-	\$ -	1	\$ 7,765.00	1	\$ 7,765.00	
ACCESSIBLE PARK BENCH	EACH	\$ 2,000.00	4	\$ 8,000.00	-	\$ -		\$ 2,000.00		\$ 4,000.00	
PLAYGROUND SAFETY SURFACE TRANSITION (CONCRET RAMP)	EACH	\$ 1,500.00	1	\$ 1,500.00	1	\$ 1,500.00	1	\$ 1,500.00	1	\$ 1,500.00	
REPLACE PLAYGROUND EQUIPMENT [SEE NOTE]	ALLOWANCE	VARIES	1	\$ 20,750.00		\$ -	1	\$ 21,500.00	1	\$ 21,500.00	
PLAY EQUIPMENT REMOVAL [SEE NOTE]	ALLOWANCE	VARIES	-	\$ -	-	\$ -	-	\$ -	-	\$ -	
DINOSAUR ROCKER - REINSTALL WITH NEW FOOTING	EACH	\$ 1,300.00	-	\$ -	-	\$ -	-	\$ -	1	\$ 1,300.00	
BRAILE PARK SIGNAGE	EACH	\$ 300.00	1	\$ 300.00	1	\$ 300.00	1	\$ 300.00	1	\$ 300.00	
		SUBTOTAL	\$	46,715.00	\$	6,405.00	\$	34,820.00	\$	54,710.00	
			Remove black play structure with ground l features	e. Replace			Replace Merr	y-Go-Round	Replace Meri	ry-Go-Round	

					5			6			7			8		
				HELGESON PA			JEANET	ITE P	ARK	JOHN	I'S P	ARK	L	EGION	PAF	RK
ITEM DESCRIPTION	UNIT	UN	IIT PRICE	QTY		COST	QTY		COST	QTY		COST	QTY		c	OST
ACCESSIBLE WALKS (5' WD)	LINEAR FEET (LF)	\$	65.00	37	\$	2,405.00		\$	-	-	\$	-		-	\$	-
ACCESSIBLE PARKING SPOT (ROADWAY PAINT, CURB, SIGNAGE, CURB RAMP)	LUMP SUM	\$	8,400.00	1	\$	8,400.00	-	\$	-	-	\$	-		1	\$8	,400.00
ADA PARKING SIGN (AT EXISTING PARKING)	EACH	\$	100.00	-	\$	-	-	\$	-		\$			-	\$	-
ACCESSIBLE PICNIC TABLE (AT EXISTING SHELTER)	EACH	\$	3,500.00	-	\$	-	-	\$	-		\$	-		-	\$	-
ACCESSIBLE PICNIC AREA (TABLE, NEW CONCRETE PAD)	LUMP SUM	\$	7,765.00	-	\$	-	-	\$	-	-	\$	-		-	\$	-
ACCESSIBLE PARK BENCH	EACH	\$	2,000.00	1	\$	2,000.00	-	\$	-		\$	-		-	\$	-
PLAYGROUND SAFETY SURFACE TRANSITION (CONCRET RAMP)	EACH	\$	1,500.00	1	\$	1,500.00	1	\$	1,500.00	-	\$	-		-	\$	-
REPLACE PLAYGROUND EQUIPMENT [SEE NOTE]	ALLOWANCE	VAR	IES	-	\$	-	1	\$2	1,500.00					-	\$	-
PLAY EQUIPMENT REMOVAL [SEE NOTE]	ALLOWANCE	VAI	RIES	-	\$	-	-	\$	-	1	\$	2,000.00		-	\$	-
DINOSAUR ROCKER - REINSTALL WITH NEW FOOTING	EACH	\$	1,300.00	-	\$	-	1	\$	1,300.00		\$			-	\$	-
BRAILE PARK SIGNAGE	EACH	\$	300.00	1	\$	300.00	1	\$	300.00	1	\$	300.00		1	\$	300.00
		S	UBTOTAL	\$		14,605.00			4,600.00			2,300.00	\$		8	,700.00
			NOTES:	Existing switch not accessible Replacement in this cost es Engineering redetermine feacosts.	no tin	ot included nate. uired to	Replace Mer	rry-G	o-Round	Remove Sw	ings					

				9		10	1	1	1	.2
			LIL'S	PARK	LION	'S PARK	NEWTOW	/NE PARK	NORTHFI	ELD PARK
ITEM DESCRIPTION	UNIT	UNIT PRICE	QTY	COST	QTY	COST	QTY	COST	ОТУ	COST
ACCESSIBLE WALKS (5' WD)	LINEAR FEET (LF)	\$ 65.00	1.211	\$ 78,715.00	1,058		301	\$ 19,565.00	-	\$ -
ACCESSIBLE PARKING SPOT (ROADWAY PAINT, CURB, SIGNAGE, CURB RAMP)	LUMP SUM	\$ 8,400.00	-,	\$ -		\$ -	-	\$ -	_	\$ -
ADA PARKING SIGN (AT EXISTING PARKING)	EACH	\$ 100.00	4	\$ 400.00	-		_	\$ -	_	\$ -
ACCESSIBLE PICNIC TABLE (AT EXISTING SHELTER)	EACH	\$ 3,500.00	-	\$ -	-	Š -	-	\$ -	-	\$ -
ACCESSIBLE PICNIC AREA (TABLE, NEW CONCRETE PAD)	LUMP SUM	\$ 7,765.00	1	\$ 7,765.00		\$ -	-	\$ -	-	\$ -
ACCESSIBLE PARK BENCH	EACH	\$ 2,000.00	-	\$ -	2	\$ 4,000.00	2	\$ 4,000.00	-	\$ -
PLAYGROUND SAFETY SURFACE TRANSITION (CONCRET RAMP)	EACH	\$ 1,500.00	1	\$ 1,500.00	-	\$ -	1	\$ 1,500.00	-	\$ -
REPLACE PLAYGROUND EQUIPMENT [SEE NOTE]	ALLOWANCE	VARIES	-	\$ -	-	\$ -	-	\$ -	-	\$ -
PLAY EQUIPMENT REMOVAL [SEE NOTE]	ALLOWANCE	VARIES	-	\$ -	-	\$ -	-	\$ -	1	\$ 8,000.00
DINOSAUR ROCKER - REINSTALL WITH NEW FOOTING	EACH	\$ 1,300.00	-	\$ -	-	\$ -	-	\$ -	-	\$ -
BRAILE PARK SIGNAGE	EACH	\$ 300.00	1		1	\$ 300.00	1	\$ 300.00	-	\$ -
		SUBTOTAL	\$	88,680.00	\$	73,070.00	\$	25,365.00	\$	8,000.00
		NOTES:							redesign park	ī.
			:	13		14	1	15	1	16
				13 KVAR PARK	QUA	14 NIL PARK	ROBERT (15 D. MARTIN COMPLEX		L6 MORIAL PARK
ITEM DESCRIPTION	UNIT	UNIT PRICE	WILL PON	KVAR PARK		NIL PARK	ROBERT (SPORTS	D. MARTIN COMPLEX	RUDY'S MEN	ORIAL PARK
ITEM DESCRIPTION ACCESSIBLE WALKS (5' WD)	UNIT	UNIT PRICE	WILL PON	KVAR PARK	QU <i>A</i> QTY	COST	ROBERT (SPORTS QTY	D. MARTIN COMPLEX COST	RUDY'S MEN	ORIAL PARK
ACCESSIBLE WALKS (5' WD)	LINEAR FEET (LF)	\$ 65.00	QTY	COST \$ 10,790.00	QTY	COST - \$ -	ROBERT (SPORTS QTY	COMPLEX COST \$ 47,775.00	RUDY'S MEN	COST \$ 24,375.00
ACCESSIBLE WALKS (5' WD) ACCESSIBLE PARKING SPOT (ROADWAY PAINT, CURB, SIGNAGE, CURB RAMP)	LINEAR FEET (LF)	\$ 65.00 \$ 8,400.00	QTY 166	COST \$ 10,790.00 \$ 8,400.00		COST - \$	ROBERT (SPORTS) QTY 735	COST \$ 47,775.00	QTY 375	COST \$ 24,375.00
ACCESSIBLE WALKS (5' WD) ACCESSIBLE PARKING SPOT (ROADWAY PAINT, CURB, SIGNAGE, CURB RAMP) ADA PARKING SIGN (AT EXISTING PARKING)	LINEAR FEET (LF) LUMP SUM EACH	\$ 65.00 \$ 8,400.00 \$ 100.00	QTY 166 1	COST \$ 10,790.00 \$ 8,400.00 \$ -	QTY	COST - \$ - 1 \$ 8,400.00	ROBERT (SPORTS) QTY 735	COMPLEX COST \$ 47,775.00	RUDY'S MEN	COST \$ 24,375.00
ACCESSIBLE WALKS (5' WD) ACCESSIBLE PARKING SPOT (ROADWAY PAINT, CURB, SIGNAGE, CURB RAMP) ADA PARKING SIGN (AT EXISTING PARKING) ACCESSIBLE PICNIC TABLE (AT EXISTING SHELTER)	LINEAR FEET (LF) LUMP SUM EACH EACH	\$ 65.00 \$ 8,400.00 \$ 100.00 \$ 3,500.00	QTY 166 1 - 1	COST \$ 10,790.00 \$ 8,400.00 \$ - \$ 3,500.00	QTY 1	COST - \$ \$ 8,400.00 - \$ \$ \$ -	ROBERT (SPORTS QTY 735 - 3	COST \$ 47,775.00 \$ - \$ 300.00 \$ -	QTY 375	COST \$ 24,375.00
ACCESSIBLE WALKS (5' WD) ACCESSIBLE PARKING SPOT (ROADWAY PAINT, CURB, SIGNAGE, CURB RAMP) ADA PARKING SIGN (AT EXISTING PARKING) ACCESSIBLE PICNIC TABLE (AT EXISTING SHELTER) ACCESSIBLE PICNIC AREA (TABLE, NEW CONCRETE PAD)	LINEAR FEET (LF) LUMP SUM EACH EACH LUMP SUM	\$ 65.00 \$ 8,400.00 \$ 100.00 \$ 3,500.00 \$ 7,765.00	QTY 166 1 1 - 1 1	COST \$ 10,790.00 \$ 8,400.00 \$ - \$ 3,500.00 \$ -	QTY	COST - \$ - L \$ 8,400.00 - \$ \$ \$	ROBERT (SPORTS QTY 735 - 3 - 1	COST \$ 47,775.00 \$ - \$ 300.00 \$ - \$ 7,765.00	QTY 375 - 6	COST \$ 24,375.00 \$ - \$ 600.00 \$ - \$ - \$ - \$
ACCESSIBLE WALKS (5' WD) ACCESSIBLE PARKING SPOT (ROADWAY PAINT, CURB, SIGNAGE, CURB RAMP) ADA PARKING SIGN (AT EXISTING PARKING) ACCESSIBLE PICNIC TABLE (AT EXISTING SHELTER) ACCESSIBLE PICNIC AREA (TABLE, NEW CONCRETE PAD) ACCESSIBLE PARK BENCH	LINEAR FEET (LF) LUMP SUM EACH EACH LUMP SUM EACH	\$ 65.00 \$ 8,400.00 \$ 100.00 \$ 3,500.00 \$ 7,765.00 \$ 2,000.00	QTY 166 1 1	COST \$ 10,790.00 \$ 8,400.00 \$ - \$ 3,500.00 \$ - \$ - \$ - \$ - \$	QTY	COST - \$ - \$ \$. \$. \$. \$. \$. \$. \$. \$.	ROBERT (SPORTS	COST \$ 47,775.00 \$ - \$ 300.00 \$ - \$ 7,765.00 \$	QTY 375 - 6 - 2	COST \$ 24,375.00 \$ - \$ 600.00 \$ - \$ - \$ 4,000.00
ACCESSIBLE WALKS (5' WD) ACCESSIBLE PARKING SPOT (ROADWAY PAINT, CURB, SIGNAGE, CURB RAMP) ADA PARKING SIGN (AT EXISTING PARKING) ACCESSIBLE PICNIC TABLE (AT EXISTING SHELTER) ACCESSIBLE PICNIC AREA (TABLE, NEW CONCRETE PAD) ACCESSIBLE PARK BENCH PLAYGROUND SAFETY SURFACE TRANSITION (CONCRET RAMP)	LINEAR FEET (LF) LUMP SUM EACH EACH LUMP SUM EACH EACH EACH	\$ 65.00 \$ 8,400.00 \$ 100.00 \$ 3,500.00 \$ 7,765.00 \$ 2,000.00 \$ 1,500.00	QTY 166 1 1	COST \$ 10,790.00 \$ 8,400.00 \$ - \$ 3,500.00 \$ - \$ - \$ 1,500.00	QTY 1	COST - \$ \$ \$ \$ \$ \$ \$ \$ \$ \$ \$ \$ \$ - 5	ROBERT (SPORTS	COST \$ 47,775.00 \$ - \$ 300.00 \$ - \$ 7,765.00 \$ - \$ - \$ 7,765.00 \$ - \$ - \$ - \$ - \$ - \$ - \$ - \$ - \$ - \$	QTY 375 - 6	COST \$ 24,375.00 \$ - \$ 600.00 \$ - \$ - \$ - \$
ACCESSIBLE WALKS (5' WD) ACCESSIBLE PARKING SPOT (ROADWAY PAINT, CURB, SIGNAGE, CURB RAMP) ADA PARKING SIGN (AT EXISTING PARKING) ACCESSIBLE PICNIC TABLE (AT EXISTING SHELTER) ACCESSIBLE PICNIC AREA (TABLE, NEW CONCRETE PAD) ACCESSIBLE PARK BENCH PLAYGROUND SAFETY SURFACE TRANSITION (CONCRET RAMP) REPLACE PLAYGROUND EQUIPMENT [SEE NOTE]	LINEAR FEET (LF) LUMP SUM EACH EACH LUMP SUM EACH EACH EACH	\$ 65.00 \$ 8,400.00 \$ 100.00 \$ 3,500.00 \$ 7,765.00 \$ 2,000.00 \$ 1,500.00 VARIES	QTY 166 1 1 - 1 1	COST \$ 10,790.00 \$ 8,400.00 \$ - \$ 3,500.00 \$ - \$ 1,500.00 \$ -	QTY	COST - \$ - 1 \$ 8,400.00 - \$ - 2 \$ - 3 \$ - 3 \$ 7,765.00 - \$ 5	ROBERT (SPORTS) 735 - 3 - 1 1	COMPLEX COST \$ 47,775.00 \$ - \$ 300.00 \$ - \$ 7,765.00 \$ - \$ - \$ - \$ - \$ - \$ -	QTY 375 - 6 - 2 1	COST \$ 24,375.00 \$ - \$ 600.00 \$ - \$ 4,000.00 \$ 1,500.00 \$ -
ACCESSIBLE WALKS (5' WD) ACCESSIBLE PARKING SPOT (ROADWAY PAINT, CURB, SIGNAGE, CURB RAMP) ADA PARKING SIGN (AT EXISTING PARKING) ACCESSIBLE PICNIC TABLE (AT EXISTING SHELTER) ACCESSIBLE PICNIC AREA (TABLE, NEW CONCRETE PAD) ACCESSIBLE PARK BENCH PLAYGROUND SAFETY SURFACE TRANSITION (CONCRET RAMP) REPLACE PLAYGROUND EQUIPMENT (SEE NOTE) PLAY EQUIPMENT REMOVAL [SEE NOTE]	LINEAR FEET (LF) LUMP SUM EACH EACH LUMP SUM EACH EACH LUMP SUM EACH EACH ALLOWANCE ALLOWANCE	\$ 65.00 \$ 8,400.00 \$ 100.00 \$ 3,500.00 \$ 7,765.00 \$ 2,000.00 \$ 1,500.00 VARIES	### QTY 166 1 - - - -	COST \$ 10,790.00 \$ 8,400.00 \$ - \$ 3,500.00 \$ - \$ 1,500.00 \$ - \$ 1,500.00	QTY	COST - \$ \$ 8,400.00 - \$ \$ \$ 5 7,765.00 - \$ \$ 5	ROBERT (SPORTS	COMPLEX COST \$ 47,775.00 \$ - \$ 300.00 \$ - \$ 7,765.00 \$ - \$ - \$ - \$ - \$ -	QTY 375	COST \$ 24,375.00 \$ - \$ 600.00 \$ - \$ - \$ 4,000.00 \$ 1,500.00
ACCESSIBLE WALKS (5' WD) ACCESSIBLE PARKING SPOT (ROADWAY PAINT, CURB, SIGNAGE, CURB RAMP) ADA PARKING SIGN (AT EXISTING PARKING) ACCESSIBLE PICNIC TABLE (AT EXISTING SHELTER) ACCESSIBLE PICNIC AREA (TABLE, NEW CONCRETE PAD) ACCESSIBLE PARK BENCH PLAYGROUND SAFETY SURFACE TRANSITION (CONCRET RAMP) REPLACE PLAYGROUND EQUIPMENT [SEE NOTE] PLAY EQUIPMENT REMOVAL [SEE NOTE] DINOSAUR ROCKER - REINSTALL WITH NEW FOOTING	LINEAR FEET (LF) LUMP SUM EACH EACH LUMP SUM EACH EACH ALLOWANCE EACH ALLOWANCE EACH	\$ 65.00 \$ 8,400.00 \$ 100.00 \$ 3,500.00 \$ 7,765.00 \$ 2,000.00 \$ 1,500.00 VARIES VARIES \$ 1,300.00	### WILL PONI QTY	COST \$ 10,790.00 \$ 8,400.00 \$ - \$ 3,500.00 \$ - \$ 1,500.00 \$ - \$ 1,300.00	QTY	COST - \$ \$ \$ \$ 7,765.00 \$ \$ 1,500.00 \$	ROBERT (SPORTS)	COST \$ 47,775.00 \$ - \$ 300.00 \$ - \$ 7,765.00 \$ - \$ 7,65.00 \$ - \$ - \$ - \$ - \$ - \$ - \$ -	QTY 375 - 6 - 2 1	COST \$ 24,375.00 \$ - \$ 600.00 \$ - \$ - \$ 4,000.00 \$ 1,500.00 \$ - \$ - \$ -
ACCESSIBLE WALKS (5' WD) ACCESSIBLE PARKING SPOT (ROADWAY PAINT, CURB, SIGNAGE, CURB RAMP) ADA PARKING SIGN (AT EXISTING PARKING) ACCESSIBLE PICNIC TABLE (AT EXISTING SHELTER) ACCESSIBLE PICNIC AREA (TABLE, NEW CONCRETE PAD) ACCESSIBLE PARK BENCH PLAYGROUND SAFETY SURFACE TRANSITION (CONCRET RAMP) REPLACE PLAYGROUND EQUIPMENT [SEE NOTE] PLAY EQUIPMENT REMOVAL [SEE NOTE]	LINEAR FEET (LF) LUMP SUM EACH EACH LUMP SUM EACH EACH LUMP SUM EACH EACH ALLOWANCE ALLOWANCE	\$ 65.00 \$ 8,400.00 \$ 100.00 \$ 3,500.00 \$ 7,765.00 \$ 2,000.00 \$ 1,500.00 VARIES	### WILL PONI QTY	COST \$ 10,790.00 \$ 8,400.00 \$ - \$ 3,500.00 \$ - \$ 1,500.00 \$ - \$ 1,500.00	QTY 1	COST - \$ \$ \$ \$ 7,765.00 \$ \$ 1,500.00 \$	ROBERT (SPORTS QTY 735 - 3 - 1 1	COMPLEX COST \$ 47,775.00 \$ - \$ 300.00 \$ - \$ 7,765.00 \$ - \$ - \$ - \$ - \$ -	QTY 375	COST \$ 24,375.00 \$ - \$ 600.00 \$ - \$ 4,000.00 \$ 1,500.00 \$ -

TOTAL	VILLA	GE P	ARK

				ITEM COST
ITEM DESCRIPTION	UNIT	UNIT PRICE	TOTAL QTY	SUBTOTAL
ACCESSIBLE WALKS (5' WD)	LINEAR FEET (LF)	\$ 65.00	4,080	265,200
ACCESSIBLE PARKING SPOT (ROADWAY PAINT, CURB, SIGNAGE, CURB RAMP)	LUMP SUM	\$ 8,400.00	6	50,400
ADA PARKING SIGN (AT EXISTING PARKING)	EACH	\$ 100.00	13	1,300
ACCESSIBLE PICNIC TABLE (AT EXISTING SHELTER)	EACH	\$ 3,500.00	2	7,000
ACCESSIBLE PICNIC AREA (TABLE, NEW CONCRETE PAD)	LUMP SUM	\$ 7,765.00	6	46,590
ACCESSIBLE PARK BENCH	EACH	\$ 2,000.00	14	28,000
PLAYGROUND SAFETY SURFACE TRANSITION (CONCRET RAMP)	EACH	\$ 1,500.00	11	16,500
REPLACE PLAYGROUND EQUIPMENT [SEE NOTE]	ALLOWANCE	VARIES	4	85,250
PLAY EQUIPMENT REMOVAL [SEE NOTE]	ALLOWANCE	VARIES	2	10,000
DINOSAUR ROCKER - REINSTALL WITH NEW FOOTING	EACH	\$ 1,300.00	3	3,900
BRAILE PARK SIGNAGE	EACH	\$ 300.00	15	4,500
		SUBTOTAL	\$	518,640.00



Blatt Park

REFERENCES

- ADA Accessibility Guidelines for Buildings and Facilities (ADAAG) as published by the U.S. Architectural and Transportation Barriers Compliance Board.
 - ► Chapter 10- Accessibility Guidelines for Play Areas. https://www.access-board.gov/ada/guides/chapter-10-play-areas eas/#a-summary-of-accessibility-guidelines-for-play-areas
- Public Playground Safety Handbook, as published by the U.S. Consumer Product Safety Commission
 - https://www.cpsc.gov/s3fs-public/325.pdf
- ☐ Illinois Department of Transportation, Bureau of Local Roads and Streets Manual
 - https://idot.illinois.gov/Assets/uploads/files/Doing-Business/Manuals-Guides-&-Handbooks/Highways/Local-Roads-and-Streets/Local%20Roads%20and%20Streets%20Manual.pdf
- ☐ Illinois Department of Transportation, Bureau of Design and Environment Manual
 - https://idot.illinois.gov/Assets/uploads/files/Doing-Business/Manuals-Guides-&-Handbooks/Highways/Design-and-Environment/Design%20and%20Environment%20Manual,%20Bureau%20of.pdf